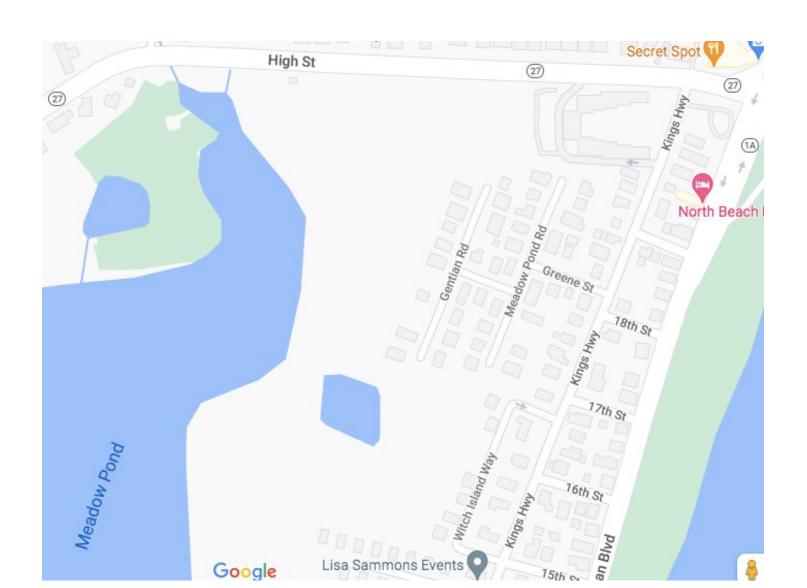



Greene St-Meadow Pond-Gentian Rd neighborhood, North Beach area of Hampton, NH





Hampton

Flood problems overflow

North Beach residents make frustrations known

BY PATRICK CRONIN

HAMPTON - Several resi- of the stagnant water. dents of North Beach told lack of drainage.

lack of drainage has been town. a consistent problem in the area for over 25 years.

"When it rains, our streets get around in a canoe a few flood," Bassett said. "This times a year." Hangen said. flooding problem is persis- Selectmen Rick Griffin said

- King's Highway, Greene right now. Street and Gentian Road Selectmen suggested to the - is not only dealing with North Beach residents they the tides but also the marsh. consider putting forth a war-

He showed selectmen the fact that drainage project pictures of flooded streets, were in the last budget but water up to the doorways were eliminated due to the of homes and a kid using a default budget. boogle board in the "lake" Hangen also added he known as Greene Street. plans to forward the select-

Bassett said flooding in men a priority list of other the neighborhood makes areas in town that need it impossible for some res- drainage.

idents to get to work and poses a health threat because

Department of Public selectmen Monday night Works Director John Hangen that they're sick and tired of agreed with the residents the flooding that occurs in that its "a deplorable living their neighborhood due to condition to have the roads Tom Bassett, speaking on drainage. But, he added, the behalf of 20 neighbors that problem doesn't only affect were at the meeting, said the North Beach, but the entire

"You shouldn't have to live in Hampton and expect to

he sees the lack of drainage The area in question the biggest problem in town

Flooding problem is not new (July 2006) but it's more frequent and extensive



2021 Flood Study

Town of Hampton Warrant Article (2018) funds study on sources of and solutions to flooding.

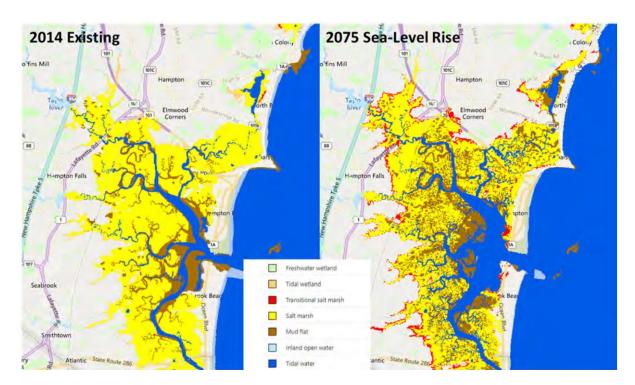


Figure 16 Sea Level Effecting Marshes Model

HAMPTON FLOOD MITIGATION ANALYSIS

Final Engineering Report

Prepared for:


Town of Hampton, NH

April 2021



global **environmental** and **advisory** solutions





Flood waters flow through storm drains & over edge of pond



Coastal Hazards Adaptation Team (CHAT)

- Flood water quality concerns raised at June 2022 CHAT meeting
- Kirsten Howard, NH Dept Environmental Services, contacts Sally Soule
- Testing begins September 2022 in Meadow Pond Neighborhood



Sally Soule and Aidan Barry, Gentian Rd, Sept 13, 2022



Sample Date	STATION_ID	ENTEROCOCCUS MPN/100ML
	01-HHT	884
September 22	01-HHT	1,565
	03-HHT	1,396
December 22	MP-HHT	213
March 23	01-HHT	10
	01-HHT	41
	02-HHT	not sampled
May 23	03-HHT	581
	01-HHT	
		1,172 457
	03-HHT 01-HHT	
June 23		1,607
	02-HHT	1,597
	03-HHT	17,329
July 23	MP-HHT	109
	01-HHT	2,064
	02-HHT	2,755
	03-HHT	2,282
August 23	01-HHT	2,489
	02-HHT	2,851
	03-HHT	2,014
September 23	01-HHT	146
	02-HHT	368
	03-HHT	not sampled
	MP-HHT	805
October 23	01-HHT	2,809
	02-HHT	24,196
	03-HHT	14,316
March 23	01-HHT	52
	02-HHT	119
	03-HHT	41

Walking & playing in contaminated water 5 July 2023



Letter to neighborhood & notification to DPW with assistance from FRN Program



Flood Ready Neighborhoods Event

Greene St-Meadow Pond-Gentian Rd Neighborhood

August 3, 2023

Sally Soule &
Aidan Barry of
DES discuss water
contamination
problem



Flood Ready Neighborhood meeting Sept 13, 2023, Meadow Pond





Partnerships mutual benefits

Meadow Pond
 Neighborhood's resilience
 capacity grows thanks to
 interactions with local and
 state-level actors

 NH DES gains better perspective to become more responsive and adjustable to meet individual needs and priorities







